soofa sign

The neighborhood news feed for smart cities.

Parks & Recreation Commission Meeting August 21, 2024



A 100% solar-powered, turnkey solution for city communication and wayfinding.




On-demand pedestrian data.



Install in minutes with no wires. 100% Sustainable.



Increase access to vital community information.





Performance

- Upto 23 hours operating hours/day
- Sensor-enabled LED overhead light illuminates screen in the dark
- Soofa Operations Team monitors performance metrics remotely

Durability

- Proven seamless operation in extreme temperatures -10 to 100F (From Vegas to Boston)
- Epoxy powder-coating protects from graffiti, rust and corrosion

Specs

Solar powered

- · Solar panel: 65W
- · Battery: 24V, 12Ah
- · Wireless connectivity

Electronic paper display

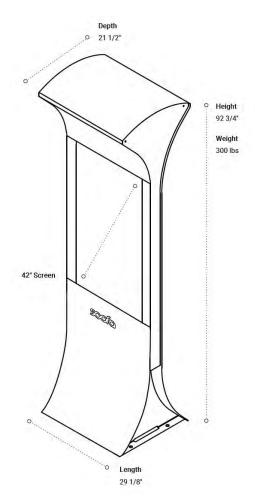
- · Sixteen shades of grey
- · 42" screen size
- · High resolution imaging

Beautiful, sturdy design

- · Structure: steel
- Finish: zinc & polyester powder coated

Simple, four bolt installation

- · Suggested anchors
- · 8" 1/2 dia. threaded rods
- · 1/2" theft proof nuts



Widgets customized for every city

Soofa signs can integrate with a transit API or GTFS feed to display real-time transit for pedestrians.

The transit applet updates every two minutes, and displays the line, location, and next scheduled arrival.





Generate community revenue with advertising

Ads take 80% of screen space

Digital ads display for minutes within the hour while still keeping your community feed on the screen for all to see.

Your preferred widget stays at the bottom





Enhance wayfinding and welcome visitors with custom vinyl decals.

Help pedestrians navigate the area and drive traffic to local attractions and businesses with an eye-catching vinyl sticker reflecting the character of the neighborhood.





Timely and relevant updates in just a few clicks.

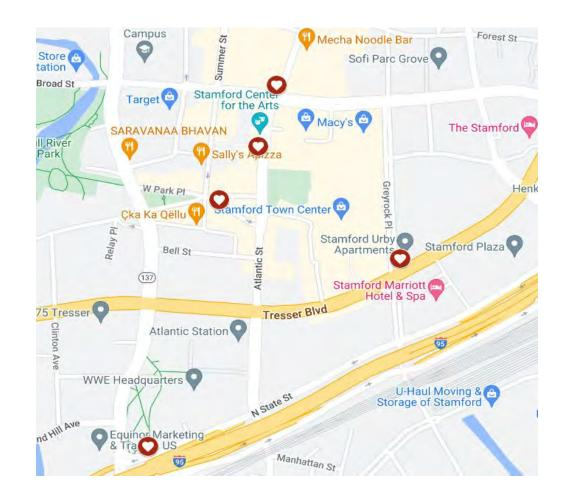
Our platform, SoofaTalk, allows cities to post to Signs instantly across different neighborhoods.





Proposed Locations:

- 1. 677 Washington Boulevard
- 2. 6 Bedford St
- 3. 73 Atlantic st
- 4. 15 Bank St
- 5. 1 Greyrock Pl




Atlantic st 73

41.054263933768546, -73.53949829808371

Sign is placed at red arrow. Sign screen faces direction of red arrow (left image),

Facing: East



Bank St 15

41.053120145571555, -73.54047476661559

Sign is placed at red arrow. Sign screen faces direction of red arrow (left image),

Facing: South East



